

A comparison between geochemistry of metapelites of Hindoli and Jahazpur Groups: Two Precambrian low-grade metasedimentary sequences in NW India

A. Saxena¹, M.K. Pandit¹* and B.S. Bali²

 Department of Geology, University of Rajasthan, Jaipur 302055, India
Department of Geology & Geophysics, University of Kashmir, Srinagar 180 005, India Received 15 February 2009; accepted 2 June 2009

Abstract

The Bundelkhand-Aravalli craton is the most important lithotectonic unit in the central and western India where Paleoproterozoic Aravalli Supracrustal sequence has been deposited over an Archaean basement, the latter also known as the Banded Gneiss Complex (BGC). A NE-trending linear metasedimentary sequence, designated as the Jahazpur Belt occurs along the eastern fringe of the Aravalli Supergroup. This belt comprises low-grade metasedimentary assemblages of Hindoli (lower unit) and Jabhazpur (upper unit) Groups. Although predominantly pelitic in composition, both the groups show subtle variations in geochemical characteristics, such as in SiO₂, Al₂O₃, TiO₂ etc. and critical trace element (Th, Sc, Rb, etc.) characteristics. CIA (Chemical Index of Alteration) values vary from 73 to 79 in Hindoli metapelites and from 71 to 81 in Jahazpur metapelites indicating moderate to high degree of weathering and alteration in both the cases. The CIA data underline a granodioritic to tonalitic source composition for Hindoli metapelites could be analogous to the Banded Gneiss Complex (BGC) which includes TTG gneisses as a major component.

Keywords: Metapelite, Geochemistry, Jahazpur Belt, Precambrian, NW India,

1. Introduction

Geochemical characteristics of pelitic rocks can be used to decipher the provenance characteristics and paleoweathering process(s). Their well-preserved geochemical signatures and perfect homogenization offer reliable constraints in such studies including the tectonic and crustal extraction events and mantle evolution (Taylor and McLennan, 1985; Nesbitt and Young, 1982; Fedo et al., 1995; Bhat and Ghosh, 2001). It has also been demonstrated that low-grade metamorphic rocks can also be used in such studies as their chemical characteristics may not have been significantly altered. Metapelite geochemistry has been successfully employed to deduce the provenance and to examine post depositional compositional changes in many Precambrian terranes of the world (for details see Wronkiewicz and Condie, 1987; 1989; Feng and Kerrich, 1990; Fedo et al., 1996). In the Indian context such studies have been carried out in some parts of Himalaya and southern Indian craton (Bhat and Ghosh, 2001; Dayal and Murthy, 2006; Rao and Prashad, 1995; Mishra and Rajamani, 2003; Nagrajan et al., 2007).

*Corresponding author. E-mail address (es): mpandit_jp1@sancharnet.in However, not much is known from the Precambrian terrane of NW India exposed along the NE- trending Aravalli Mountain range.

Present study is aimed to compare the geochemical characteristics of two Precambrian low-grade metasedimentary sequences, namely Hindoli and Jahazpur Groups that form the SE fringe of the Aravalli Fold Belt in NW India (Fig. 1). The main purpose of the paper is to infer the provenance characteristics for these groups by using metapelite geochemistry as a tool and to contribute in resolving the issue of the geological ages of these groups which has remained contentious ever since the pioneer studies by Heron (1936). He classified the present day Mangalwar Complex, Hindoli and the Jahazpur Groups as part of the Banded Gneiss Complex (BGC), the Aravalli Group and the Raialo Group, respectively; thereby assigning an Archaean age to the BGC and a Proterozoic age to the Hindoli and Jahazpur Groups. On the contrary, Raja Rao and Gupta (1965), Prasad (1982), and Gupta et al. (1980) included all these three sequences into Bhilwara Supergroup of Archaean age. Some of the more recent studies identify both Hindoli and Jahazpur Groups as Proterozoic in age (Bose and Sharma, 1992). We have analyzed metapelite samples from both the sequences and results are compared and discussed in this paper.

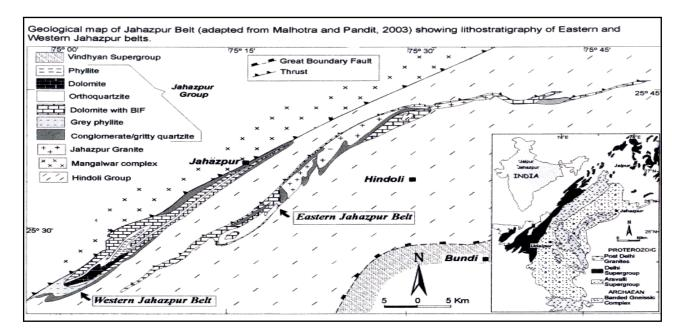


Fig. 1. Lithostratigraphic map of part of NW India showing the disposition of Hindoli and Jahazpur Groups in NW India (adapted from Malhotra and Pandit, 2000 and Geological Survey of India publications).

2. Geological Setting

The Indian shield can be subdivided into three prominent Precambrian cratonic nuclei, namely Dharwar in southern India, Singhbhum in eastern India and Bundelkhand-Aravalli in central and western India. The oldest unit in Bundelkhand is the Banded Gniess Complex (BGC of Heron, 1953) which has been dated at 3.3 Ga (Gopalan et al., 1990; Roy and Kröner, 1996; Wiedenbecke et al., 1996). It is in turn overlain by two Proterozoic supracrustal sequences, namely Aravalli (Palaeoproterozoic) and Delhi Supergroups (Meso- to Neo-proterozoic). There are number of metasedimentary belts within or around BGC and other older rocks. One such metasedimentary belt, designated as the Jahazpur belt, occurs along the eastern fringe of the Aravalli Supergroup, (Fig. 1). It contains two stratigraphic units, the older Hindoli Group and a vounger Jahazpur Group with an intervening unconformity between the two (Malhotra and Pandit, 2000).Heron (1953) correlated Jahazpur series with the Raialo series and assigned it a post-Aravalli and pre-Delhi, Mesoproterozoic status. Sharma and Roy (1986), Sharma (1988), Bose and Sharma (1992) considered that Hindoli Group was deposited over Jahazpur Granites thus according a Proterozoic age to both Hindoli and Jahazpur Groups. The Structural and stratigraphic break between the Jahazpur and Hindoli Groups was also observed by Malhotra and Pandit (2000). According to Pandit et al. (2003), the Jahazpur carbonates show similarity in Cisotopic characteristics with some Paleoproterozoic carbonates of Aravalli Supergroup, however, they did

not find any δ^{13} C excursion generally seen in Paleoproterozoic carbonates including Aravalli type region around Udaipur. The Jahazpur Belt is sandwiched between the cratonic terrane of BGC and associated supracrustals on its west and the Paleo- to Meso-proterozoic sediments of Vindhyan Supergroup (see Malone et al., 2008) on the east. Heron (1917) correlated this belt with the Gwalior series of Central India while Gupta (1934) designated it as the eastern part of Aravalli Supergroup (erstwhile System). Deb et al. (2002) reported U - Pb zircon ages between 3259-1877 Ma for the felsic volcanics, interbedded with the Hindoli metasedimentary rocks. Hindoli Group is an assemblage of low-grade metamorphic sequence of metagreywackes, metapelits with a bimodal volcanic sequence. The Jahazpur Group rocks are exposed as two NE - SW trending sub-parallel linear belts; the eastern belt and the western belt. The Hindoli Group has been broadly classified by Malhotra (1998) into a Lower Hindoli Formation (LHF) and an Upper Hindoli Formation (UHF). The LHF dominantly constitutes a bimodal volcanic sequence while UHF comprises a turbidite assemblage of metagreywacke and metapelite with BIF, dolomite and chert. The rocks of Jahazpur Group occur in two linear sub-belts, designated as the western and the eastern sub- belts (Malhotra and Pandit, 2000). These two sub- belts contain a sequence of dolomite, BIF, orthoquatzite and carbonaceous phyllites, unconformably overlying the basement. The entire litho-package is developed in the western subbelt while only the lower part of the sequence is exposed in the eastern belt. The eastern belt is intruded by composite granitoid pluton; the Jahazpur granite.

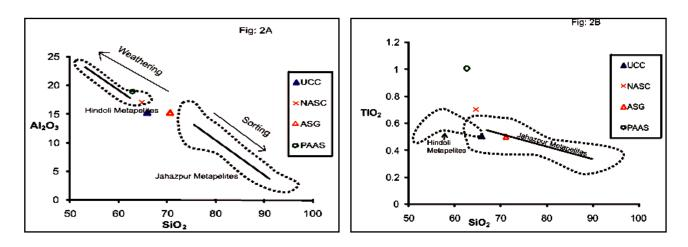


Fig. 2. SiO_2 variation against some major oxides for Hindoli and Jahazpur metapelites; (A) SiO_2 vs. Al_2O_3 diagram showing strong negative correlation and dominant weathering and mineral sorting trends for both Hindoli and Jahazpur samples, (B) SiO_2 vs. TiO_2 diagram showing two different clusters for Hindoli and Jahazpur Samples. Data for UCC and PAAS from Taylor and McLennan (1985) and Young (1999), NASC from Condie (1993), ASG from Banerjee and Bhattacharya (1994), RGP from Bhat and Ghosh (2001) and Migmatites of BGC from Bose et al. (1996) have also been plotted.

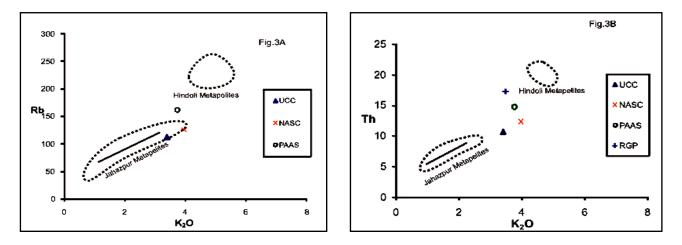


Fig 3. Variation in trace elements against K_2O in Hindoli and Jahazpur metapelites. (A) K_2O vs. Rb diagram showing two separate clusters for Hindoli and Jahazpur samples. (B) K_2O vs. Th diagram showing difference in both Hindoli and Jahazpur metapelites. Hindoli samples are richer in Rb as well as in Th as compared to Jahazpur phyllites.

This Granite is considered to be intrusive into Hindoli Group and is basement to Jahazpur Group (Sinha Roy, 1985; Gupta et al., 1997).

3. Geochemistry

Seventeen representative samples of Hindoli and Jahazpur metapellite (phyllite) were analyzed for major and trace element geochemistry. The samples were powdered to 200 mesh size in a Ball Mill pulverizer. Pressed powder pellets were prepared and major and trace element analyses were done by Wavelength Dispersive X-Ray Fluorescence (WD- XRF) at Wadia Institute of Himalayan Geology (WIHG), Dehradun (India).

4. Major and trace element characteristics

The metapelites of Jahazpur Group have a wide variation in SiO₂ content, which ranges from 64 to 94 wt% as compared to a much restricted range shown by Hindoli Group (51 to 66 wt%). Al₂O₃ in Jahazpur rocks varies between 7.5 and 15 wt% while in Hindoli it ranges from 18 to 23 wt%. These two most dominant elements also show a strong negative correlation (r = -0.9) with respect to each other (Jahazpur Metapelites r = -0.76; Hindoli Metapelites r = -0.92); which indicates weathering as a dominant process. These values were also compared with different standards (like UCC, NASC) and Aravalli Supergroup (ASG) samples. The

average of Aravalli samples plots in between these two groups. Majority of samples show a general negative correlation of SiO_2 with other elements. Similar behavior is also observed in case of TiO₂.

The Hindoli samples are relatively enriched (0.5 to 0.8 wt %) as compared to Jahazpur samples (0.35 to 0.62wt %). These two groups plot as separate clusters (Fig. 2) on account of variation in such elemental abundances.

Trace elements are more reliable for inferring the initial constituents of the source rock. Hindoli and Jahazpur metapelites show a large variation in trace elements, particularly in the concentration of large ion lithophile elements. These elements are highly mobile in post-depositional metamorphic and metasomatic processes. Some critical trace element characteristics (Rb, Ba, Th, Sc, and Y) show positive, linear trends with Al₂O₃ and K₂O, indicating a clay mineral control. Rb is abundant in rocks of both Hindoli and Jahazpur Groups.

The high content of Rb appears to be related to a high degree of K-metasomatism in these metapelites. Feldspar is a major host of Rb and Ba in terrigeneous sedimentary rocks. In the present study, a high positive correlation between Rb and K_2O (r = 0.9) for both Hindoli (r = 0.7) and Jahazpur metapelites (r = 0.95) suggests that the distribution of these elements is controlled mainly by Rb (Fig. 3a) incorporation into silicate. Both Rb and K contents of rocks may, therefore, be changed by weathering processes, involving formation of clay minerals such as kaolinite that acts as receptor for subsequent addition of K to form sericite/illite during diagenetic and later metasomatic processes.

Zr, Nb, Y, Th, and U are incompatible during most igneous processes; therefore, they tend to be enriched in felsic as compared to mafic rocks. These elements are generally resistant to change during weathering and alteration processes. Th shows positive relationship with K_2O . Hindoli samples show higher values as comparative to Jahazpur phyllites (Fig. 3b). Th in Hindoli Group varies from 18 to 22 ppm (average - 20 ppm), whereas in Jahazpur pelites, it ranges from 5 to 10 ppm (average of 7 ppm). The average Th content of upper continental crustal (UCC) is 10.7 ppm, (Taylor and McLennan, 1985) and in North American Shale Composite (NASC) it is 12.3 ppm.

5. Discussion

These two metasedimentary lithounts have been classified in the $100*TiO_2/Zr$ versus Al_2O_3/SiO_2 binary plot (Fig. 4) proposed by Garcia et al. (1994) to measure the maturity of shales. The $100*TiO_2/Zr$ ratio for Hindoli samples varies from 0.15 to 0.59 and for Jahazpur samples from 0.01 to 0.33. Most of the Jahazpur samples lie in sandstone field while the

Hindoli samples show a shale affinity. These indicate that the Jahazpur metapelites are relatively less mature than Hindoli metapelites and other post Archaean Shale, such as NASC and PAAS. High CIA values reflect the removal of labile cations (e.g. Ca^{2+} , Na^+ , K^+) relative to stable residual constituents (Al³⁺, Ti⁴⁺) during weathering (Nesbitt and Young, 1982). Conversely, low CIA values indicate the near absence of chemical alteration or weathering and consequently might reflect cool /or arid conditions (Nesbitt and Young, 1982).

The A-CN-K plot is a useful tool to examine provenance and weathering histories (and K-metasomatism) because predictable systematic trends are associated with weathering of fresh bed rock (Nesbitt and Young, 1982; Fedo et al., 1995). To achieve the same objective the CIA values of Hindoli and Jahazpur Groups were plotted in the Al₂O₃-(CaO+Na₂O)-K₂O triangular diagram along with some standards i.e. NASC, UCC, PAAS, ASG, BGC, average Granite and average Granodiorite (Taylor and McLennan, 1985).

In the A-CN-K diagram, intensely weathered samples plot in position commensurate with high CIA (80-100), whereas incipiently weathered samples plot near the feldspar join (CIA= 50-70). The CIA values of Hindoli metapelites vary between 73 and 79 while in Jahazpur pelites they deviate from 71 to 81. These CIA value indicate moderate to high degree of weathering and alteration. In A-CN-K diagram (Fig. 5) Hindoli and Jahazpur samples show a trend that indicates an unweathered plagioclase - K-feldspar source composition.

The Hindoli samples form a cluster while the Jahazpur samples define an array of CIA values. Their backward projection shows granite to granodioritic source material which is more similar to the BGC. The Th/Sc versus Sc plot (Fig. 6) is a useful discriminator for deciphering source rock characteristics (McLennan and Taylor, 1991; Cullers, 2002) because it is generally unaffected by the sorting process. Th/Sc vs. Sc diagram shows that most of Hindoli metapelite samples fall in the Beitbridge Group (Fedo et al., 1996) which have had somewhat more felsic source and also overlap with the Mozan Group (Fedo et al., 1996) of rocks.

The Th/Sc ratio can be plotted against concentration of Sc that is more sensitive to provenance composition than REE (Fedo et al., 1997a). The Hindoli metapelites fall close to UCC, PAAS, and NASC values (Fig. 6) underlining a felsic rather mafic source.

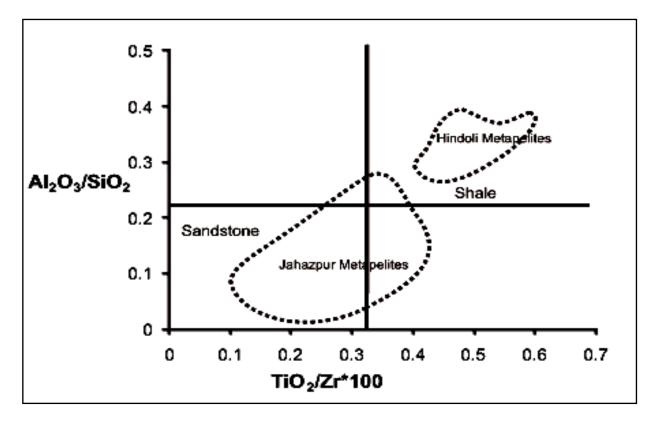
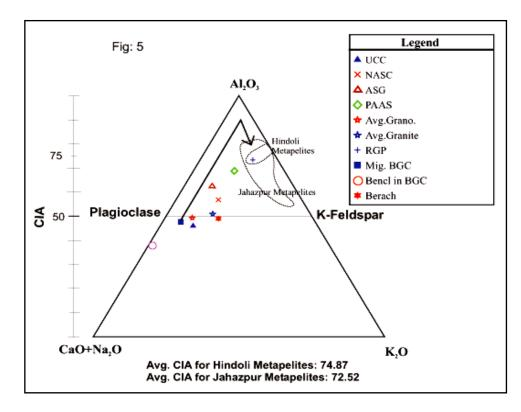


Fig. 4. Al_2O_3/SiO_2 vs. $100*TiO_2/Zr$ diagram showing shale affinity for Hindoli and sandstone affinity for Jahazpur metapelites (fields after Garcia et al., 1994)



 $\label{eq:Fig-5} Fig-5. \ Al_2O_3-CaO^*+ \ Na_2O- \ K_2O \ (A-CN-K) \ diagram \ showing \ a \ cluster \ for \ Hindoli \ metapelites \ and \ a \ linear \ trend \ for \ Jahazpur \ samples \ (Nesbitt \ and \ Young, \ 1982). \ Hindoli \ sample \ values \ overlap \ Jahazpur \ Group \ field.$

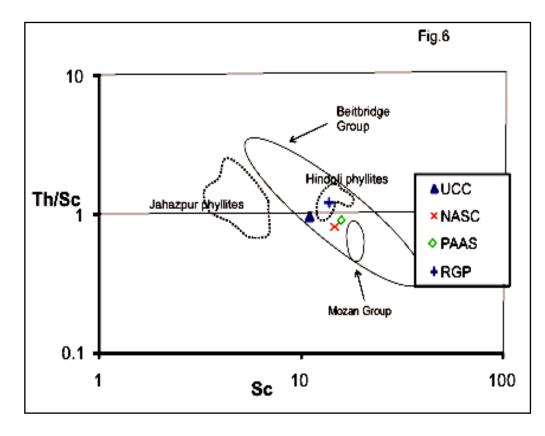


Fig 6. Th/Sc vs. Sc diagram showing similarity between Hindoli metasediments and Beitbridge Group rocks (Boryta and Condie, 1990). However, Jahazpur samples show some scatter trend but they also lie near Th/Sc =1 value.

6. Conclusions

Both Hindoli and Jahazpur Group rocks have closely comparable geochemical characteristics and elemental trends. A granodioritic to tonalitic source composition for Hindoli metasediments can be inferred from the CIA data while Jahazpur metapelites can be related to a more felsic source (granitic). A probable and likely source for the Hindoli metapelites might be the Banded Gneiss Complex (BGC) or similar lithology, which is mainly composed of granite gneiss (at times trondhejmitic) and minor hornblende granite and amphibolites (Gopalan et al., 1990; Ahmad and Tarney, 1994). The higher SiO₂ abundance and a high SiO₂/MgO ratio of Jahazpur metapelites suggest a fairly large felsic component in the provenance. It is also reflected by higher Th/Sc ratio. Hindoli as well as Jahazpur Group of rocks contain considerably higher amount of K₂O than expected (indicated by less steep trend; Fedo et al., 1995), which can be attributed to a possible K-metasomatism. The rocks affected by Kmetasomatism generally exhibit lower values than the premetasomatised composition (Fedo et al., 1995). Metasomatic enrichment of potassium to sediments and sedimentary rocks produces mineralogical changes that alter the earlier composition (Glazner, 1988; Nesbitt and Young, 1982; Sutton and Maynard, 1992; Condie,

1993; Fedo et al., 1997a, 1997b). K-metasomatism is particularly common, which involves conversion of kaoline to illite by reaction with K- bearing pore water (Fedo et al., 1995).

Acknowledgements

We are thankful to the Director, Wadia Institute of Himalayan Geology, Dehradun for permission and to Dr. P.P. Khanna for providing laboratory facilities for geochemical analyses. We are thankful to Dr. Rajesh Sharma (Wadia Institute of Himalayan Geology) for his help in many ways. Discussions with Dr. L.S. Shekhawat and Dr. Pankaj Saini (Geological Survey of India) are thanked for fruitful discussion. We are thankful to the reviewer for constructive comments and to the Chief Editor for his help and useful suggestions.

References

Ahmad, T., Tarney, J., 1994. North Indian Proterozoic volcanic products of lithosphere extension: geochemical studies bearing on lithosphere derivation rather than crustal contamination. In: Casshyap S. M. (Ed.). Rifted Basin and Aulocogens, pp. 130-147.

- Bhat, M.I., Ghosh, S.K., 2001. Geochemistry of the 2.51 Ga old Rampur Group Pelites, western Himalayas: implications for their provenance and weathering. Precambrian Research, vol. 108, pp. 1-16.
- Boryta, M., Condie, K.C., 1990. Geochemistry and origin of the Archaean Beitbridge complex, Limpopo Belt, South Africa. Journal of Geological Society of London, vol. 147, pp. 229-239.
- Bose, U., Sharma, A.K., 1992. The volcano-sedimentary association of the Precambrian Hindoli supracrustals in southeast Rajasthan. Journal of Geological Society of India, vol. 40, pp. 359-369.
- Condie, K.C., 1993. Chemical composition and evolution of the upper continental crust: contrasting results from surface samples and shales. Chemical Geology, vol. 104, pp. 1-37.
- Cullers, R.L., 2002. Implications of elemental concentrations for provenance, redox conditions, and metamorphic studies of shales and limestones near Pueblo, Co, USA. Chemical Geology, vol. 191, pp. 305-327.
- Dayal, A.M., Murthy, S.N., 2006. Geochemistry of Pakhal Shales. Journal of Geological Society of India, vol. 67, pp. 770-776.
- Deb, M., Ralph, T., Dragan, K., 2002. Hindoli Group of rocks in the eastern fringe of the Aravalli – Dehli Orogenic Belt Archaean secondary greenston belt or Proterozoic Supracrustals Gondwana Research (GNL Newsletter No. 19), vol. 5, pp. 879-83.
- Fedo, C.M., Eriksson, K.A., Krogstad, E.J., 1996. Geochemistry of shales from the Archaean (~ 3.0 Ga) Buhwa Greenstone Belt, Zimbabwe: Implications for provenance and source – area weathering. Geochimica et Cosmochimica Acta, vol. 60, No. 10, pp. 1751-1763.
- Fedo, C.M., Nesbitt, H.W., Young, G.M., 1995. Unraveling the effects of Potassium metasomatism in sedimentary rocks and paleosols, with implications for paleoweathering conditions and provenance. Geology, vol. 23, no. 10: pp. 921-924.
- Fedo, C.M., Young, G.M., Nesbitt, H.W., 1997a. Paleoclimatic control on the composition of the Paleoproterozoic Serpent Formation, Huronian Supergroup, Canada: a greenhouse to icehouse transition. Precambrian Research. vol. 86, pp. 201-223.
- Fedo, C.M., Young, G.M., Nesbitt, H.W., Hanchar, J.M., 1997b. Potassic and sodic metasomatism in southern provenance of Canadain shield: Evidence from Paleoproterozoic Serpent Formation, Huronian Supergroup, Canada. Precambrian Research, vol. 84, pp. 201-223.
- Feng, R., Kerrich, R., 1990. Geochemistry of fine grained clastic sediments in the Archaean Abitibi greenstone belt, Canada: Implication for provenance and tectonic setting. Geochimica et Cosmochimica Acta, vol. 54, pp. 1061-1081.
- Garcia D., Fonteilles, M., Moutte, J., 1994. Sedimentary fractionation between Al, Ti, and Zr and genesis of strongly peraluminous granites. Journal of Geology, vol. 102, pp. 411-422.
- Glazner, A.F., 1988. Stratigraphy, structure, and potassic alteration of Miocene volcanic rocks in Sleeping Beauty area, central Mojave Desert, California. Geological Society of America Bulletin, vol. 100, pp. 424-435.

- Gopalan, K., MacDougall, J.D., Roy, A.B., Murli, A.V., 1990. Sm-Nd evidence for 3.3 Ga old rocks in Rajasthan, NW India. Precambrian Research, vol.48, pp. 287-297.
- Gupta P., Arora, Y.K., Mathur, R.K., Iqbaluddin, Prashad, B., Sahai, T.N., Sharma, S.B., 1997. Lithostratigraphic map of the Aravalli region, southern Rajasthan and northeastern Gujarat. Geological Survey of India, Jaipur.
- Gupta, B.C., 1934. The Geology of Central Mewar. Geological Survey of India Memoir, vol. 65, pt. 2, pp. 107-169.
- Gupta, S.N., Arora, Y.K., Mathir, R.K., Iqbaluddin, Prasad, B., Sahai, T.N., Sharma, S.B., 1980. Explanatory brochure to the geological map of Aravalli region, southern Rajasthan and southeastern Gujarat. Geological Survey of India Publication, 38 p.
- Heron, A.M., 1917. Geology of Southeastern Rajaputana and Adjoining Districts. Geological Survey of India Memoir, vol. 45, 128 p.
- Heron, A.M., (1936). Geology of Southeastern Rajputana. Geological Survey of India Memoir. v. 68, 120 p.
- Heron, A.M., 1953. Geology of Central Rajputana. Geological Survey of India Memoir, vol. 79, 389 p.
- Malhotra, G., 1998. Geology of Jahazpur Group in southeastern Rajasthan with special reference to its stratigraphic status. Ph.D. thesis, Department of Geology, University of Rajasthan, 116 p, (unpublished).
- Malhotra, G., Pandit, M.K., 2000. Geology and mineralization of the Jahazpur Belt, Southeastern Rajasthan. In. Deb M. (Edt.), Crustal evolution and metallogeny in the NW Indian Shield. Narosa publishing, New Delhi, pp. 115-125.
- Malone, S.J., Meert, J.G., Banerjee, D.M., Pandit, M.K., Tamrat, E., Kamenov, G.D., Pradhan, V.R., Sohl, L.E., 2008. Paleomagnetism and detrital zircon geochronology of the Upper Vindhyan Sequence, Son Valley and Rajasthan, India: A ca. 1000 Ma closure age for the Purana Basins Precambrian Research, vol. 164, pp. 137-159.
- McLennan, S.M., Taylor, S.R., 1991. Sedimentary rocks and crustal evolution: tectonic setting and secular trends. Journal of Geology, vol. 99, pp. 1 -21.
- Mishra, M., Rajamani, V., (2003). Geochemistry of the Archaean metasedimentary rocks from the Ramgiri Schist Belt, Eastern Dharwar Craton, India: Implications to crustal evolution. Journal of Geological Society of India, vol. 62, pp. 717-738.
- Nagrajan, R., Armstrong-Altrin, J.S., Nagendra, R., Madhavaraju, J., Moutte, J., 2007. Petrography and geochemistry of terrigenous sedimentary rocks in the Neoproterozoic Rabanpalli Formation, Bhima basin, southeren India: Implications for palaeoweathering conditions, provenance and source rock composition. Journal of Geological Society of India, vol. 70, pp. 297-312.
- Nesbitt, H. W. and Young, G. M. (1982). Early Proterozoic climates and plate motions inferred from major element chemistry of lutites. Nature, v. 299. pp. 715-717.
- Pandit, M.K., Sial, A.N., Malhotra, G., Shekhawat, L.S., Ferreira, V.P., 2003. C-, O- isotopic and whole-rock Geochemistry of Proterozoic Jahazpur Carbonates, NW Indian Craton. Gondwana Research, vol. 6, pp. 513-522.
- Prasad, B., 1982. Geology of pre- Aravalli Formations, Chittaurgarh district, Rajasthan. Records in Geological Survey of India, vol. 112, pt. 7, pp. 26-45.

- Raja Rao, C.S., Gupta, B.D., 1965. Relationship between the Gwalior and Jahazpur Formations in Rajasthan. Current Science, vol. 34, no. 24, pp. 693-694.
- Rao, K.B., Prasad, M.H., 1995. Geochemistry of the phyllites of the Copper Mountain Region, Sandur Schist Belt, Karnataka. Journal of Geological Society of India, vol. 46, pp. 485-495.
- Roy, A.B., Kröner, A., 1996. Single zircon evaporation ages constraining the growth of the Archaean Aravalli craton, northwest Indian shield. Geological Magazine, vol. 133, pp. 333-342.
- Sharma, R.S., 1988. Patterns of metamorphism in the Precambrian rocks of Aravalli mountain belt, in Precambrian of Aravalli Mountain, Rajasthan, India; (Edt.) A.B. Roy. Memoir, Geological Survey of India, vol. 7, pp. 33-75.
- Sharma, R.S., Roy A.B., 1986. Evolution of Precambrian Lithosphere. The Indian Lithosphere. Indian Natural Science Academic Publications, New Delhi, pp. 1-14.
- Sinha-Roy, S., 1985. Granite-greenstone sequences and geotectonic development in SE Rajasthan. Bulletin Geological Mining and Metallurgical Society of India, vol. 53, pp. 115-123.

- Sutton, S.J., Maynard, J.B., 1992. Multiple alteration events in the history of a sub-Huronian regolith at Lauzon Bay, Ontario. Canadian Journal of Earth Science, vol. 29, pp. 432-445.
- Taylor, S.R., McLennan, M.S., 1985. The Continental Crust, its Composition and Evolution: an example of Chemical Record Preserved in Sedimentary Rocks. Blackwell Scientific Publication, 312 p.
- Wiedenbeck, M., Goswami, J.N., Roy, A.B., 1996. Stablization of Aravalli Craton of northwestern India at 2.5 Ga: an ion microprobe study. Chemical Geology, vol. 129, pp. 325-340
- Wronkiewicz, D.J., Condie, K.C., 1987. Geochemistry of Archaean shales from Witwatersrand Supergroup, South Africa: source-area weathering and provenance. Geochimica et Cosmochimica Acta, vol. 51, pp. 2401-2416.
- Wronkiewicz, D.J., Condie, K.C., 1989. Geochemistry and provenance of sediments from Pongola Supergroup, South Africa: evidence for a 3.0 Ga old continental craton. Geochimica et Cosmochimica Acta, vol. 53, pp. 1537-1549.