Rethinking the Concept of Healthy Living in Urban Neighborhoods During the Corona Pandemic era and after

¹Kasra Ketabollahi, ²Agostino Petrillo, ^{3*}Morteza Mirgholami

¹Ph.D. Candidate in Urbanism, Faculty of Architecture & Urbanism, Tabriz Islamic Art University, Iran
²Associate Professor in Urban Sociology, Department of Urban Planning, Faculty of Architecture & Urban Studies (DAStU),

Polytechnic University of Milan, Italy

^{3*} Professor in Urbanism, Department of Urbanism, Faculty of Architecture & Urbanism, Tabriz Islamic Art University, Tabriz, Iran.

Recieved 2023.04.27; Accepted 2023.07.01

ABSTRACT: The neighborhood is considered as the center of thinking about the City. Neighborhoods have undergone changes in different eras based on different crises. The emergence of the Corona pandemic has caused immediate changes in the way of living and the creation of new demands in the last four years. The daily concerns caused by the pandemic have put the dwellers' physical, mental, and psychological health at risk. Therefore, the research's main goal is to rethink the concept of neighborhood health as required in the post-pandemic era. This research was developed based on the correspondence of experiences and literature of "contemporary neighborhood" and "pandemic concept." Based on theme base method, studies related to the "pandemic" were investigated to base the obtained data on the content matching of two concepts of the contemporary neighborhood and pandemic and to make it possible to realize the research goals.

Based on the findings, eighteen criteria related to place, ten related to biopsychology, and seven related to biomedicine have been promoted in contemporary urban planning. The summation of the criteria related to the contemporary neighborhood also confirms eighteen criteria. Examining the content of the basis of livability criteria in the pandemic era and the contemporary neighborhood shows that these two phenomena (chronological) not only do not have a fundamental conflict with each other in content, but the content coherence between the criteria is evident.

Keywords: Contemporary Neighborhood, Pandemic, Place-Oriented, Health.

INTRODUCTION

The neighborhood has always been considered a turning point in planning and thinking about the City. In the past, neighborhoods had internal cohesion and spatial continuity and were in good condition regarding the homogeneity of the social fabric. Neighborhoods were mainly formed based on class, belief, or livelihood, and the worldview governing the neighborhood embodied a spatial/social boundary (Ketabollahi et al., 2021). In the past, neighborhoods played a role in the political development of society, and many national movements started from neighborhoods. The neighborhood can be considered a second home for people who, after their homes, spend an important part of their lives there and are familiar with it. The second home has lost its

role and functional importance in today's contemporary neighborhood. Its conceptual framework has been shaken, and this factor has caused a decrease in the residents' sense of belonging to the contemporary neighborhood.

On the other hand, living in a contemporary neighborhood has become even more important due to the lifestyle change caused by the pandemic (Doostvandi et al., 2022) and thus requires more serious attention. Therefore, this research has two goals: firstly, to rethink the concept of the contemporary neighborhood as the biological center of the City based on two physical/spatial and social/economic components. Secondly, to rethink the concept of neighborhood health as required by the post-pandemic era, which needs to be studied by focusing on the post-corona neighborhood model (Fig 1).

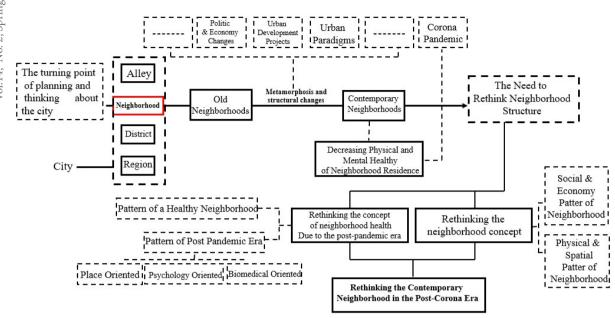


Fig. 1: Statement Framework

MATERIALS AND METHODS

The current research has an applied-developmental purpose. The nature of this scientific-review research is forward-looking in terms of time, and based on the correspondence of experiences and literature, the two fundamental concepts of "contemporary neighborhood" and the emerging concept of "pandemic" have been developed. The research method used in this study is thematic. Thematic content evaluation is a strategy and method of data simplification in which qualitative data are divided, classified, summarized, and reconstructed in a way that retains the most important index data during the research process.

Content evaluation is a process used to evaluate textual data, and it is one of the specialized methods in scientific data processing. It determines the presence of expected concepts and words in the text.

Studies related to the concept of "neighborhood" have examined two components: physical/spatial and social/economic, using resources on urban planning. Additionally, studies related to the "pandemic" were analyzed through ScienceDirect, Springer, Scopus, Elsevier, and PubMed searches, focusing on "biomedicine, biopsychology, and habitat." After reviewing 112 valid articles, data were obtained to describe the contemporary and pandemic neighborhood concepts and to achieve the research objectives.

The keywords used in finding articles include "neighborhood and neighborhood unit, Corona, Covid-19, pandemic, Salem city, Salem neighborhood," and a combination of these words. The validity of the publication (Q1 and Q2), the year of publication (2019 and onwards), and the expertise of the authors in the field of habitat and ecology (urban development, architecture, urban design and planning, sociology, and psychology) were the most important search filters for the authors (Fig 2). Furthermore, to select sources, evaluate information and analyze the basic content related to the keywords, the authors consulted professors from the urban planning department of Milan Polytechnic University and the urban planning department of Tabriz Islamic Art University.

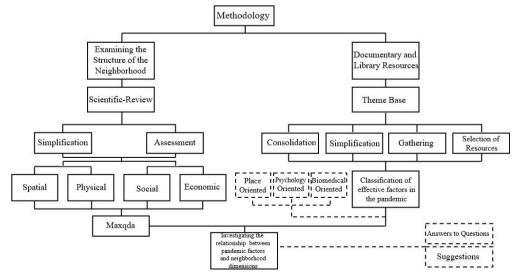


Fig. 2: Methodology Process

Research Literature

The review of previous research on the factors influencing the health of residents during the COVID-19 pandemic shows a wide range of human,

health, and environmental factors, as demonstrated in the table below. These studies encompass a broad spectrum of factors (Table 1).

Table 1: Summary of Previous Research Related to Pandemic and Neighborhood

Indicator	Summary of the Research	Year	thinkers
Parks and green spaces	The researchers conducted a study to measure the impact of neighborhood parks on depression, anxiety, and loneliness. They found that in urban areas, having more neighborhood	2022	Bustamante et al.
Parks and green spaces, social	parks was associated with lower levels of depression and anxiety. This indicates that green spaces should be considered	2020	Sekar and Cornell.
deprivation	for future interventions during epidemics, as exposure to residential green spaces is linked to better mental and physical health.	2021	Venter et al.
Green and blue spaces	green and blue spaces, like lakes and rivers, have healing and spiritual benefits for the elderly. The elderly also value parks as places to socialize and interact with others.	2021	Finlay et al. a Finlay et al. b
		2021	Pouso et al.
Social spaces		2020	Derks et al.
Social spaces		2021	Dzhambov et al.
	Exposure to green and open spaces, the possibility of	2021	Geng et al.
Public uses of passages, malls, cathedrals	establishing social relations while maintaining social distance, the cause of morale renewal, and the possibility of physical	2020	Grima et al.
Interactive spaces	activities, especially during quarantine.	2021	Heo et al.
Open and interactive spaces		2022	Larson et al.
LandUses and open spaces		2020	Lesser & Nienhuis.
Landoses and open spaces		2021	Levinger et al.
Having amenities, including open spaces	It examined the level of access to basic facilities such as safe drinking water, sewage disposal, access to hospitals, quiet houses, and population density, focusing on the marginal areas of the cities.	2020	Mitra et al.
permanent job		2021	Soga et al.
	Investigating the relationship between economic and social factors in the formation and exacerbation of corona disease	2020	Suzuki et al.
Government support and public participation		2021	Tomasso et al.
		2022	Young et al.
The use of grounded theory in identifying the differences in areas infected with corona disease	Focusing on the principle of the mode of the disease, including the identification of hot spots of the disease at the regional level Comparative investigation and relationship between the physical characteristics of the 22 districts of Tehran with the amount of information on disease prevalence and mortality	2021 2020	Lak et al. Sharifi et al.
Density, occupancy level, height, number of residents of the building unit	Place factors such as density, dimensions, and the house's features have been considered.	2020	Ren et al.
Personal health and the environment	Biomedical review by criteria of age and sex, geography (regional geography, most prominently infections and deaths in London at the time), deprivation, ethnicity, occupation, inclusion in health groups, mortality in care homes, and comorbidities.	2020	Public Health England
Depression and aggression	The effects of the Covid-19 quarantine on mental health highlights that it has a negative impact, especially on depression. However, stable neighborhood relationships have been found to moderate these effects, suggesting the significance of the social environment for mental health during this pandemic. The study underlines the importance of future research on how changes in social relationships affect individuals during such crises.	2022	O'Donnell et al.

Continiue of Table 1: Summary of Previous Research Related to Pandemic and Neighborhood

Indicator	Summary of the Research	Year	thinkers
Social cohesion, pedestrian spaces within the context of the neighborhood	Three dimensions of the neighborhood environment influence social connectedness: interaction with neighbors, involvement with neighborhood-based organizations, and pedestrian outdoor spaces. While 71% of participants felt a strong sense of belonging to their community, 39% reported feeling lonely. Many individuals relied on pre-existing social ties during the pandemic to maintain connections. However, voluntary participation in local activities was important for more isolated elderly individuals. The relative accessibility of connecting with others in their neighborhood helped reduce persistent loneliness.	2022	Ottoni et al.
Age, wealth/deprivation, and ethnicity	A study that examines the neighborhood-level reasons for Covid-19 deaths during the initial surge and peak of the U.K. epidemic in London from March to April 2020. The study used an innovative method called the difference-in-spatial-boundary method to analyze differences between neighborhoods that share a border. The findings suggest that higher deaths are associated with Asian and black ethnic groups, socio-economic disadvantage, large families (possibly due to overcrowding), and fewer individuals in younger age groups. The study reinforces the evidence that age, wealth/deprivation, and ethnicity are key risk factors for higher death rates from Covid-19.	2020	Harris
urban density and the spread of epidemic disease; travel, transportation, and global/local tensions; Socio-spatial inferences of distancing measures; Geographical locations, home areas and home ranges 's place attachment, personal space, and the manner of enjoying the place; The spatiality of emerging post-pandemic lifestyles/work	Investigating the relationship between the real and new normal based on three key factors: urban dynamics, urban dynamics, and work and life patterns.	2020	Salama
Background diseases and unhealthy lifestyles, such as tobacco and alcohol use	An investigation into the relationship between underlying diseases and unhealthy lifestyles, such as tobacco and alcohol use, and their impact on disease rates and mortality.	2021	National Conference of State Legislatures
The impact of Covid on the surrounding areas,			
Proximity and "15-minute city" in peripheral areas	Investigating the situation of the surrounding areas after Covid-19, focusing on the City of Milan	2022	Petrillo & Pasqui
With a focus on Italy and the effects of the pandemic on relationships and social status			

City and health in the 1980s, the global approach of "Healthy Cities" was supported by the WHO, which focused on the relationship between urban planning and public health (Ketabollahi & Mirgholami, 2021, 4). health is more than just the absence of disease and disability. It is a state of physical, mental, and social well-being that recognizes the rights of every human being irrespective of their race, religion, political beliefs, economic status, or social situation. (WHO, 1998, 2)¹. This definition from the World Health Organization challenges the common assumption

that health matters should be left solely to health professionals (Barton & Tsourou, 2011).

"Health planning" is a new term that has emerged and is now used by urban planners who always seek to link the urban environment with urban residents' physical and mental health (Thompson, 2007, I). It is important to note that the concept of health in cities has evolved beyond individual health and hygiene and has acquired a new meaning that requires more specialized intervention from urban planners and designers.

The approach to a healthy city has gained double importance since the emergence of the pandemic crisis in 2019, and its impacts need to be examined with a focus on the neighborhood scale (Howell, 2013, 24). Neighborhood during the emergence of COVID-19.

Since 1974, the role of environment design-related fields in people's living experience and health status has been considered. With the prevalence of pandemics, the importance of the environment, space, and place as human habitats has doubled. This period is called biolocation briefly. Therefore, biolocation seeks to create healthy places in the post-COVID era by achieving the achievements of biomedicine and psychobiology, and a dominant pattern at the level of cities and neighborhoods should replace this trend. This classification is based on the examination of intervention methods and common theories in the health sector, which, of course, nowadays, the focus is on the simultaneous use of all three elements in promoting public health (Fig 3).

Traditionally, cities have evolved to effectively and efficiently address public health and other security threats (Lai et al., 2020). The bubonic plague in the 18th century, the cholera epidemics in the 19th century, and the Spanish flu that emerged in the 20th century all demonstrated that non-pharmaceutical interventions could play a very important role in controlling pandemics and epidemics in cities (Dahlgren & Whitehead, 1991).

The coronavirus disease emerged in China in 2019 and is recognized as one of human history's most severe public health crises (Lai et al., 2020). Since the pandemic outbreak in Wuhan, monitoring the series of actions

cities took in response to this disease indicates four distinct periods. The first was the obligation to close cities, the second was cautiously reopening public spaces, the third was utilizing public spaces for indoor activities, and finally, confronting a new situation referred to as the new normal or post-corona.

While there has been a significant amount of research on the pandemic in urban areas, there is still limited research on how the pandemic operates at the neighborhood level. (Heo et al., 2020; Lee et al., 2021). Although there is limited research on the pandemic at the neighborhood level, it is believed that the built environment at small and medium scales, such as the neighborhood level and public spaces, can influence exposure to the spread of the disease. (Heo et al., 2020).

Factors Affecting Living Experience During The Pandemic Place Oriented Factors Affecting Residents' Living Experience

It is important to study neighborhood characteristics as individuals spend significant time at home and in their neighborhoods. Living in a compact neighborhood can have several benefits, such as promoting physical activity, increasing social interaction, and sharing public amenities. However, if the density increases and causes overcrowding or increases face-to-face contact, it may lead to increased disease transmission during a pandemic. (Sharifi & Khavarian-Amsir 2020; Rocklov & Jodin 2020). One possible reason is that people living in denser neighborhoods, with more local amenities and walkability, may be better

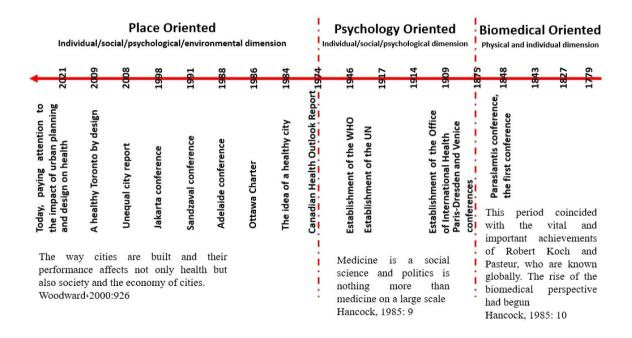


Fig 3: Evolution of the Concept of Health in the World

able to reduce their extensive mobility and maintain social distance. Two studies (Chan 2020) have shown that during social distancing restrictions, individuals living in dense areas reduce their trips more than those living in less dense areas.

Ashbar (2021) Various factors, such as better disease awareness, improved internet infrastructure for online options, and pedestrian access to essential stores in local areas, may contribute to a lower pandemic spread in compact neighborhoods. Additionally, living in a compact neighborhood can encourage physical activity. Urban areas tend to be denser than suburban areas and have better walkability than Western cities. (Sallis et al. 2016; Giles-Corti et al. 2016). It has been suggested that physical activity may enhance immunity (Neiman & Weintz 2019) and hence reduce the risk of contracting COVID-19 (Zhang et al. 2020). In addition to population density, several studies have examined other aspects of neighborhood design, such as the number of residential units in each building.

Overcrowding in households is a constant risk factor for COVID-19 (Barker, 2020). Several COVID-19 studies have included household size (Emeruwa et al., 2020; Cromer et al., 2020; Nguyen et al., 2020) or crowding (Emeruwa et al., 2020; Bryan et al., 2020; Cromer et al., 2020) and all have reported a positive association. Housing design features that may reduce transmission include low-rise building structures (Megahed & Ghoneim, sufficient space to reduce overcrowding and allow for working from home Kang et al., 2020; Megahed and Gonim, 2020), and ventilation (Megahed & Gonim, 2020). Overall, findings suggest that the social-economic status of residents is likely a more important factor than the type of housing (Zhang et al., 2022, 10). Factors related to urban form and physical characteristics of the built environment, such as density, accessibility, design and configuration of urban infrastructure such as street networks and transportation, employment and service location, and the location and distribution patterns of other urban services such as recreational facilities, hospitals, restaurants, supermarkets, places of worship, also affect the spread of the pandemic (Lai et al., 2020; Lak et al., 2020; Megahed & Ghoneim 2020; Mollalo et al., 2020). Among the urban form factors (i.e., physical environment, land use, and public transportation facilities), the strongest relationship with the disease incidence in neighborhoods is related to land use. Pharmacies had the strongest association with the incidence of COVID-19, followed by local shopping centers and retailers. The positive relationship between land use factors and the number of COVID-19 cases indicates that these factors can be fundamental determinants of overall neighborhood losses. This is where better access to the internet and the promotion of online shopping can be prioritized in this regard. The fact that disease clusters are in areas with lower socio-economic status once again underscores the need for actions to reduce social and economic inequalities in the City.

Biomedical-Oriented Factors Affecting Residents' Living Experience

The approach taken by countries in dealing with the COVID-19 pandemic varied and significantly affected planning and the incidence and mortality statistics. Most initial studies have been conducted in the United States or China, which have adopted different strategies to

combat the pandemic. The United States adopted a mitigation strategy, including the closure of non-essential businesses and schools reopening in May. About half of the states had introduced mask mandates by August 2020 (Chen et al., 2021). In contrast, China adopted a strict containment strategy with quarantine in cities with cases, testing, and sample isolation. Therefore, these differences may also affect how the neighborhood environment affects the transmission of COVID-19 on a smaller scale. Universal vaccination, social distancing, adherence to health guidelines such as frequent washing and disinfecting of surfaces and hands, and wearing masks were essential in reducing disease transmission and have been added to residents' living experiences in all countries over the past five years. Many health issues affect different age groups and regions in various cities during the pandemic. One of these issues is the age and underlying diseases of individuals.

Lacan (2020) found that individuals over 65 who suffer from other chronic illnesses and have limited ability to perform independent household tasks are particularly vulnerable to COVID-19. Additionally, Lipi et al. (2020) argued that factors such as being male, over the age of sixty, and having pre-existing health conditions (such as chronic diseases like diabetes, high blood pressure, chronic respiratory diseases, cancer, and cardiovascular disorders) are determinants of the incidence and death rates caused by COVID-19.

Psychosocial Factors Affecting Residents' Living Experience

Many studies show that considering some auxiliary variables such as average income (Credit, 2020; Nguyen et al., 2020), insurance status (Cromer et al., 2020), poverty rates (Bryan et al., 2020; Cromer et al., 2020; Nguyen et al. 2020), and composite criteria (DiMaggio et al., 2020; Birenbaum-Armeleli & Chassida, 2020) age, lifestyle status, racial differences, and underlying diseases can indirectly impact the severity of the situation. Social cohesion is likely one of the factors that can play a key role in protecting overall mental health and responding to pandemics (Ehsan & De Silva, 2015; Henderson et al., 2021).

In particular, positive social relationships in a neighborhood may be vital during times of crisis, as it facilitates shared goals, support, belonging, and a unified response, especially when individuals and other social groups are not available due to movement restrictions. Reviewed studies included longitudinal and cross-sectional designs. Longitudinal studies typically measured the mental health of participants before and during the first wave of COVID-19 (e.g., Niedzwiedz et al., 2021), while several cross-sectional studies compared mental health among individuals living under quarantine/isolation, heavily impacted areas of the pandemic, to those who were not affected or less affected by the pandemic or restrictions (e.g., You et al., 2020; Lee et al., 2020). To date, only one non-cohort study has been identified that compares individual-level changes in mental health before and during the pandemic. Thus, evidence is still emerging to determine the precise effects of quarantine on individuals' mental health.

Positive social connections and social cohesion are important for health outcomes, and Being part of a group with positive social connections and qualities such as belonging, shared purpose, and group support also supports mental health. Social support exists for various groups, including neighborhoods. Literature shows that the social aspects of neighborhoods, defined in various forms as neighborhood cohesion,

social capital, belonging, collective efficacy, disruption, and safety, have beneficial and protective effects on mental health and well-being (Ruiz et al., 2019). This highlights the significance of social environments during collective crises like pandemics. Studies indicate a positive link between community cohesion and resilience to natural disasters, though the strength of this relationship varies. (Townshend et al., 2015).

The relationship between humans and nature can also spread diseases, including those shared between humans and animals. Approximately two-thirds of human infectious diseases originate from domestic or wild animals. The emergence of the coronavirus is believed to be linked to an animal disease that has spread to humans. Conserving natural habitats, minimizing land use changes, and reducing pollution can help prevent the spread of such diseases. The United Nations Environment Programme has identified the unsustainable use of natural resources as a major factor in transmitting shared diseases between humans and animals. (UNEP, 2020).

In areas with seasonal floods or winds, unprecedented precipitation and extreme temperatures caused by climate change and rapid urbanization can overload inadequate drainage and sewage systems and accelerate the spread of waterborne diseases and infections. To reduce the emergence and spread of infectious diseases in the future and increase long-term

health and resilience, emphasis should be placed on preserving and revitalizing green-blue networks and landscape corridors throughout the regions in land use and environmental planning (Brown & Mijic, 2019). Green-blue networks help facilitate interactions between domestic and wild animals and humans and improve climate resilience, health, wellbeing, and biodiversity (Brown & Mijic, 2019). City density does not seem to be the sole factor contributing to the spread or mortality rate of COVID-19. Other factors, such as access to services, demographics, pre-existing health conditions, social infrastructure, and timely response measures, play a significant role. Density can facilitate connectivity and emergency response when appropriately supported by good design and adequate service provision. (Fang & Wahba, 2020).

The COVID-19 pandemic has resulted in a fast response at the neighborhood level by adapting public spaces to support emergency services. This has included setting up temporary hospitals, warehouses, and other facilities to improve neighborhood response capacity. The ability of public spaces to serve as a "public health center" has proven to be crucial during this time. (Aerts et al., 2020). Setting up health stations in public spaces is another way to raise public awareness and increase prevention and health. In general, multiple factors can influence the patterns of pandemic expansion, and the summary of studies conducted is shown in the following (Table 2 & Fig 4).

Table 2: Components and Indicators Effective in the Spread of the Pandemic at the Neighborhood Scale

Resources	Sub-criterion	criterion	
(Sharifi & Khavarian-Garmsir 2020; Wilkinson 2020)		The quality of the residential area	
(Bryan et al. 2020; Wilkinson 2020)		Average housing area in the neighborhoods	
(DiMaggio 2020; Wilkinson 2020)	Characteristics of the built environment	Building density	
(Huang et al., 2020)		building height	
(Huang et al., 2020)		View to the sky - the openness of the sky.	
(Cromer et al 2020; Emeruwa 2020)		Number of residential units in the building	
(Brito et al 2020; Franch-Pardo et al 2020; Lai et al 2020; Liu et al 2020; Mollalo et al 2019; Sangiorgio & Parisi 2020)		Land use composition	
(Huang et al., 2020)]	Diversity of land use	
(Franch-Pardo et al 2020; Jin et al 2020; Ren et al 2020)		Several neighborhood centers (supermarket, bakery, grocery store.)	
(Franch-Pardo et al 2020; Pourghasemi et al 2020; Ren et al 2020)		The number of banks	
(Franch-Pardo et al 2020; Jin et al 2020; Ren et al 2020)	Land uses	Number of chain stores	
(Franch-Pardo et al 2020; Liu et al 2020; Sharifi & Khavarian-Garmsir 2020)		The proportion of undeveloped areas	
(Franch-Pardo et al 2020; Jin et al 2020; Ren et al 2020; Sangiorgio & Parisi 2020)		The area ratio of educational, cultural, and religious centers	
(Franch-Pardo et al 2020; Lak et al 2020; Sangiorgio & Parisi 2020)		The number of pharmacies	
(Ren et al 2020; Jin et al 2020; You et al 2020)		The number of hospitals designated to deal with the pandemic	

Continuue of Table 2: Components and Indicators Effective in the Spread of the Pandemic at the Neighborhood Scale

Resources	Sub-criterion	criterion
(Franch-Pardo et al 2020; Jin et al 2020; Ren et al 2020)		Access to public transportation
(Huang et al., 2020)	1	Transportation density
(Credit et al., 2020)		Access to cycling
(Brito et al 2020; Franch-Pardo et al 2020; Jin et al 2020; Lai et al 2020; Mollalo et al 2019, 2020; Ren et al 2020)	Access and infrastructure	Access to parts and blocks
(Brito et al 2020; Bryan 2020; Credit 2020; Jin et al 2020; Lai et al 2020; Liu et al 2020; Mollalo et al 2019; Ren et al 2020)		Access to medical centers
(Bustamante et al 2022; Huang et al 2020; You et al 2020; Mossabir et al 2021; Wiles et al 2012)		Density and access to green space
(Brown and Mijic, 2019)		Density and access to water networks
(Franch-Pardo et al 2020; Mollalo et al 2019; Sharifi & Khavarian- Garmsir 2020)	Weather conditions and	The average number of contaminated days per year
(Bryan et al 2020; Franch-Pardo et al 2020; Mollalo et al 2019; Sharifi & Khavarian-Garmsir 2020)		Average levels of environmental pollution (air, water, soil)
(Sharifi & Khavarian-Garmsir, 2020)	natural environment	Temperature, wind speed, and humidity
(Sharifi & Khavarian-Garmsir 2020; Wilkinson 2020)		The average state of cleanliness of the environment (the amount of waste in the neighborhood and the water cycle)
(Lai et al. 2020; Mollalo et al. 2019; Wilkinson 2020)		Per capita, land use related to health
(Bryan et al. 2020; Mollalo et al. 2019; Wilkinson 2020)	Infrastructure	Educational uses per capita
(Mollalo et al. 2019)	111111111111111111111111111111111111111	cultural-religious places per capita
(Bryan et al., 2020)		Internet access
(Franch-Pardo et al 2020; Lai et al 2020; Mollalo et al 2019; Sannigrahi et al 2020)	Population	Percentage of the working population
(Sharifi & Khavarian-Garmsir 2020; Wilkinson 2020)	Economic	The proportion of the population above the poverty line
(Lai et al. 2020; Liu et al. 2020; Wilkinson 2020)	Identita Destiningtion	Belonging to the neighborhood
(Glover et al 2020; Lai et al 2020; Liu et al 2020; Wilkinson 2020)	Identity, Participation	The level of social capital
(Sharifi & Khavarian-Garmsir, 2020)	education	Percentage of the population with a higher education degre
(Franch-Pardo et al 2020; Kim & Bostwick 2020; Wilkinson 2020)	Life style	Percentage of population with chronic diseases and pre-existing health conditions (such as diabetes, asthma, obesity, and high blood pressure)
(Bryan et al 2020; Franch-Pardo et al 2020; Kiaghadi et al 2020; Lai et al 2020; Liu et al 2020; Mollalo et al 2019; Ren et al 2020; Wilkinson 2020)	population	Percentage of elderly population (over 65 years old)
(Public Health England 2020)		Percentage of elderly population (over 40 years old)
(Azevedo et al 2020, Vittor et al 2006)	coexistence	The degree of coexistence with animals
(Birenbaum-Carmeli et al 2020; Bryan et al 2020; Credit 2020; DiMaggio 2020; Emeruwa 2020; Franch-Pardo et al 2020; Gu et al 2020; Huang et al 2020; Joseph 2020; Lai et al 2020; Liu et al 2020; Peng et al 2020; Ren et al 2020; Sharifi & Khavarian-Garmsir, 2020; Vahidi 2020; Wilkinson 2020)	population	population density
(DiMaggio, 2020)		School density
(Peng et al. 2020; Wilkinson 2020)		Household size
(Bryan et al. 2020; Harris 2020)	Economic	Remote work at home
(Bryan et al. 2020; Harris 2020)	Hereditary	underlying diseases
(Bryan et al., 2020)	Life style	Tobacco use
(Bryan et al 2020; Credit et al 2020; Nguyen et al 2020)		Average income
(Cromer et al., 2020)	Economic	Insurance status
(Bryan et al 2020; Nguyen et al 2020; Cromer et al 2020)		poverty rate

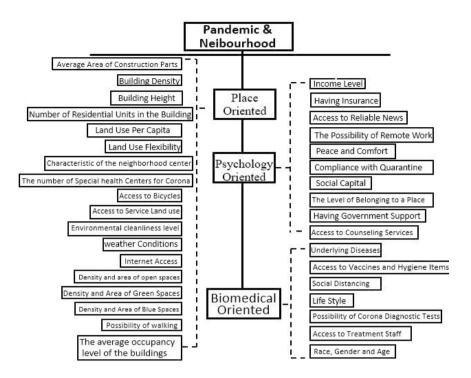


Fig 4: Pandemic Factors & Subfactors of Corona Pandemic Affectes on Neighbourhoods

Contemporary Neighborhood Social and Economic Dimension

A city is not just a physical entity but also an intellectual space or, in other words, a unifying worldview and faith that is a city's most important defining factor. Among the behaviors God has commanded in all religions are justice, neighboring, cooperation, participation, and social cohesion. Each neighborhood is a residential area for ethnic, racial, religious, and occupational groups (Latifi & SafariChabok, 2012). In the large cities of the Middle East, each neighborhood was semi-independent, with its markets, mosques, and administrative organizations dependent on the city government. Their social participation and support for each other were so great that the lack of regulations to provide social security compensated to some extent for the individual. Being a neighborhood was considered a kind of value (Soltanzadeh 2011). To define "neighborhood," originally an Arabic word, two main approaches can be generally proposed: neighborhood as a physical-spatial unit and neighborhood as a physical-spatial and social unit (Saremi & Ghazaei, 2021, 327). According to the first perspective, a neighborhood comprises various physical elements, and related activities occur in different spaces. Therefore, in this view, the neighborhood is defined as a space where relationships form within it. In the second perspective, the neighborhood's physical-spatial and social aspects play a role in its definition. Additionally, the neighborhood, in addition to having a defined spatial and geographical domain, also has a social concept. This view considers a more comprehensive concept of the neighborhood than the previous perspective (Eslami et al., 2012; Aliloo et al., 2019). The neighborhood is more than just a space; it is a social organization and a place where social networks are formed. Such a structure is more than just a space; it is an experience (Naghi Zadeh, 2008, 83). The center of the neighborhood, the main public local space and the most important

place for internalizing the concept of citizenship is considered the primary example of open spaces for establishing connective relationships in residential neighborhoods (Assar & Nazari Pour, 2012).

The dimensions of a neighborhood should be defined in a way that meets the needs and health of its residents and is defined in terms of pedestrian movement (Mansouri 2022, 1). From the perspective of Bastani Rad (2012, 2), in recognizing a neighborhood, its physical elements should be studied, especially those with a historical background and origin. Some of these elements had the same functionality in all neighborhoods, including squares, passages, alleys, streets, passages, towers and bars, gates, gardens, pavilions and houses, water structures, churches, mosques, shrines, schools, public places such as baths and public toilets, markets and important places like bazaars, caravanserais, recreational, sports, industrial, workshop places.

In studying unity and diversity in contemporary neighborhoods, factors affecting historical knowledge of the neighborhood should also be considered. These include knowledge of the geography of the neighborhood, the history of the neighborhood to obtain evidence of events and developments in the neighborhood, examining social identity from the perspective of neighborhood identity and historical background in connection with the history of each place, examining the ethnic composition and population developments of neighborhoods in connection with current urban issues, immigration to neighborhoods and their social performance, and examining prominent cultural, political, economic and influential figures in the identity of the neighborhood. A neighborhood is a social, economic, physical, and cultural identity in a city, and the emergence and formation of a city is directly related to its neighborhoods. The difference between primary cities and villages lies in their internal and external relationships, the issue of surplus production over the needs of the producing community, architecture, and

a set of quantitative and qualitative factors around the axis of economic, technological, communication, urban infrastructure, population growth, and cultural development (Shahmirzadi, 1999, 3,. Majid Zadeh, 1989, 9). These factors come to fruition within the neighborhood context. It should be acknowledged that the neighborhood's spatial/physical and social/economic structure in the contemporary City has undergone a transformation and seems to have moved away from being a cohesive self-contained unit. Many studies have focused on the direct relationship between the health of neighborhood residents and the quality of life in that neighborhood. Therefore, not only attention to physical issues but also social issues within the neighborhood and the type of neighborly relationships are of great importance. Segregation has been one of the main components of neighborhood formation in Iran and Western societies. This means that neighborhood formation in many countries has been based on social-economic, ethnic-religious, and social-economic characteristics, respectively (Saremi & Ghazaei, 2021, 325). The neighborhood manifests the lifestyle and always takes a step towards greater efficiency and responsiveness to the community's economic, social, and cultural needs (Alizadeh & Habibi, 2011, 17) and provides a comprehensive definition of society and community.

The Physical And Spatial Dimension

The neighborhood can be considered as people's second home, where they spend an important part of their lives after the house, and plays a big role in people's health. In contemporary neighborhoods, especially on the outskirts of cities, the second house has lost its role and functional importance.

Its conceptual framework has declined, and this factor has caused the residents' sense of belonging to the contemporary neighborhood to decrease. On the other hand, living in a contemporary neighborhood has become more important due to the lifestyle change caused by the pandemic and needs more serious attention.

In this regard, Nguyen and his colleagues studied the impact of environmental characteristics on the risk of contracting Covid. They identified that urban environments with mixed-use buildings, multiple traffic lanes, the number of sidewalks, and more physical disorders are associated with a higher number of cases of contracting the coronavirus. Is.

Also, denser neighborhoods with substandard and overcrowded housing, where ethnic minorities tend to live, make social distancing difficult, which is a disadvantage (Nguyen et al., 2020). Ashraf Salama (2020), in his article entitled "Coronavirus Questions that do not go away: examining the Urban and socio-spatial consequences of the Measures of COVID-19," on aspects such as lifestyle, type of home and occupation as important influencing characteristics of Covid-19 Emphasizes the risk of infection in cities. Transportation is expected to be one of the important features that will change in the future due to the pandemic. He argues, "There will be more incentives to cycle to work, encourage walking, encourage minimizing large public gatherings on transit systems or at transit and bus stops."

He also considers job typology as an important variable for resistance against Covid-19. Employed, salaried, and self-employed people create different opportunities and threats to people and how they use their homes. (Eltarabily & Elgheznawy, 2020).

They examine the relationship between the effects of the pandemic on the City and urban planning from a historical and current point of view. Their research provides new recommendations for healthy cities (Eltarabily & Elgheznawy, 2020).

They propose solutions for urban decentralization and optimal density, streetdesign, public transportation, public spaces and parks, and inequality and housing design. Congestion is identified as a risk factor. Wider sidewalks for social distancing, providing enough space for queuing at the entrance of public places, and enough furniture for the elderly are among the solutions to make the streets safer during the pandemic. Considering the flexibility of the design of public spaces enables multi-purpose spaces that can accommodate health care services. A connected system of green spaces can enable people to walk, reduce stress, and improve mental and physical health. Also, forced quarantine and staying at home has turned houses into a place to sleep, play and work. Therefore, there is a need to review the quality of house design regarding access to nature and biophilic approach, ventilation, public-private boundaries, and common spaces such as elevators, corridors, and stairs, especially in apartments.

In summary, most of these studies support the idea of walkable neighborhoods that provide work opportunities, amenities, services, and green spaces within walking distance, and flexible and smart homes with telecommuting opportunities for the community without creating overcrowded and compromising situations. They provide social conditions.

Neighborhoods can be defined according to their function and social relations. However, if we intend to determine the limits and radius of their function, it should be said that considering that the philosophy and main purpose of human creation according to the verses of the Holy Quran is worship (Dhariyat, Verse 56). Prayer is the identity of a Muslim and, in a sense, the flag of Islam, the place of the mosque, is also the identity of the place of life of Muslims or the Islamic City. The identity of the Islamic City is tied to the identity of the mosque, so it is better to consider religious use as the focus of your designs.

Regarding the boundaries and dimensions of the neighborhood, if in the design of the neighborhoods, the focus of the design is based on the religious use (mosque), then the mosque's boundary is forty cubits, and forty houses on the four sides are considered human neighbors.

The boundaries of the neighborhood in Islamic cities are at a distance of 40 blocks on each side from the religious use (mosque) (Nourian et al. 2014, 41-44), which, if we consider the width of each block on average to be 15 meters, (including the passages between the blocks), It can be said that the neighborhood is approximately six hundred meters from the sides of the mosque (Rahnama et al. 2016, 51), which is equal to the amount of distance that a person travels in 10 to 15 minutes to reach it (alignment with the theme of fifteen-minute neighborhoods in Europe and America).

It means that the neighborhood's boundaries can be assumed as a circle with a radius of 600 meters, or considering that most neighborhoods are square, its boundaries can be assumed as a square with a side length of 1200 meters and a diameter of approximately 1700 meters.

As the evidence can be observed in Yazd, Mashhad, and Tabriz., Neighborhoods in Islamic Cities have certain functional elements at the neighborhood scale. Each neighborhood center included elements such as a bazaar, mosque, Hosseiniyeh, water storage, workshops, zurkhaneh, and Maidanche. However, the mosque and bazaar have always been neighborhood centers' main and common elements (Saeidi Rezvani, 1989, 114-115).

Regarding educational use (school or school), it is important that at the beginning of Islam, the place of education was the "mosque." In this way, lesson circles were sometimes formed other than congregational prayers and sermons (Kiani Salmi & Safari, 2019). Therefore, during the early days of the rise of Islam, religious and educational use were combined and in the form of mixed religious-educational use.

So, according to the mentioned cases, we conclude that the main uses that are proposed in Islamic cities at the neighborhood level are residential, religious (the focus of the creation of each neighborhood is based on this use, such as mosques, Hosseiniyehs, and Takayas), educational (at the level Neighborhoods, such as kindergartens and elementary schools), commercial (to butchery needs including bakery, butcher, fruit shop.) And by the way, there have been some uses in the past, and today they no longer have any function or use, such as water reservoirs, drinking fountains, and public baths. Instead, several new uses are recommended for these neighborhoods according to today's conditions, such as the uses of urban facilities and equipment (such as electrical posts and telephones at the neighborhood level), green space, urban services (such as toilets, parking. at the neighborhood level), sports. (Rahnama et al., 2016, 51) (Fig 5).

RESULTS AND DISCUSSIONS

Thematic analysis was done in the context of the desirable state of the contemporary neighborhood, based on two physical/spatial and social/economic components. Investigations showed that the neighborhood, as the center of coexistence of the homogeneous masses of the society, should fulfill virtue, dignity, and participation for its residents, socially/economically. Also, the neighborhood's structure should be designed to provide the possibility of realizing a healthy

lifestyle, increasing social capital and economic self-reliance, and bringing residents a favorable psychological life experience.

This neighborhood should also meet the basic needs of the residents in the present age regarding physical/spatial aspects. Needs include the benefit of natural elements (healthy air, sky, sunshine, favorable wind, .), geographical factors (mountains, hills, valleys, rivers, canals, lakes, .), artificial elements (suitable housing, neighborhood population density, access to land uses fundamental, .). On the other hand, check the valid articles in Elsevier, ScienceDirect, Springer, Scopus, and Popmed databases based on the keywords neighborhood, pandemic, covid, and corona. In architecture, urban planning, and social sciences publications, 112 articles were found between 2019². Based on this, the measures in the face of the pandemic to reduce the prevalence and statistics of infection and death were divided into habitat, biopsychology, and biomedicine. From the set of indicators extracted on a theoretical basis, eighteen items related to habitat, ten items related to habitat, and seven items related to biomedicine were selected as the most important influencing factors in the neighborhood, with overlap and repetition in at least three references.

The relationship between the factors affecting the pandemic in the contemporary City, with the components of the contemporary neighborhood in the form of two-way pair correspondence, is significant. The findings show that these criteria do not conflict, and the content synonyms between the criteria are evident. Therefore, contemporary urban planning and neighborhood can be used to improve the health of the global community with the contemporary interpretation of pandemic factors.

By noting the factors affecting the spread of the pandemic in this research, it can be pointed out that many urban theories that have been proposed in the field of health promotion and disease reduction, including the 15-minute city-neighborhood, in recent years, can be more effective by considering features beyond spacing.

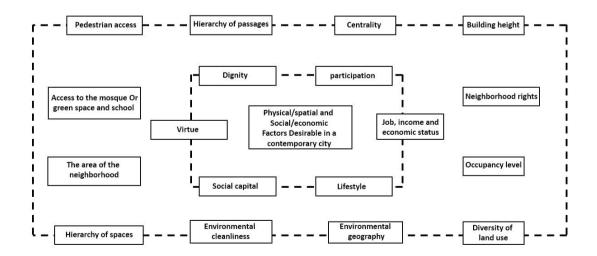


Fig 5: Optimal physical/spatial and social/economic situation in the contemporary neighborhood according to the characteristics of the pandemic

With the passage of more than four years since the emergence of the Corona crisis at the global level, the factors and categories presented in this research can be used as a reference in future related research and simultaneously with the emergence of new strains of the disease and new achievements in the field of biomedicine, hidden layers The influence of habitat and other habitats has been identified and added to the review findings of this research. As a social center, the neighborhood should bring its residents the possibility of a healthy life.

CONCLUSION

Investigations showed that the neighborhood's multiple spatial-physical and socio-economic dimensions could be effective in realizing this goal when attention is also paid to the environmental aspects in addition to the psychological and therapeutic-health aspects. What is important here is to pay attention to the solutions that guarantee a healthy life against the pandemic. Considering that pandemics are repeatable, the following suggestions are suggested to improve the quality of life in the neighborhoods and the healthy life of the residents.

- Simultaneous attention to physical and social factors in neighborhood design
- -Using new medical and psychiatric findings in neighborhood design
- Requiring the presence of doctors and psychologists in examining the outcome of neighborhood development projects on the health of the residents' behavior
- Considering the health approach as the dominant approach in the 21st century

ENDNOTES

- 1. Jakarta Charter
- 2..https://Sciencedirect.com/ https://www.elsevier.com, https://jast-journal.springeropen.com, https://www.scopus.com, https://pubmed.ncbi.nlm.nih.gov/

AUTHOR CONTRIBUTIONS

- A. Petrillo helped in the literature review, performed the experiments, compiled the data, and reviewed the conclusion and manuscript preparation.
- M. Mirgholami helped in the literature review, performed the experiments, compiled the data, and reviewed the conclusion and manuscript preparation.
- K. Ketabollahi performed the literature review and experimental design, analyzed and interpreted the data, and prepared the manuscript text and edition.

ACKNOWLEDGEMENT

This article is taken from the Research Course of Kasra Ketaboolahi, a Ph.D. Visiting Student at DAStU of the Polytechnic University of Milan, Italy, under Dr. Agostino Petrillo's supervision.

This work is based upon research funded by Iran National Science Foundation (I.N.S.F.) under project No.4014147

The authors would like to extend their appreciation to Prof. Mohammadali Keynejad, president of Tabriz Islamic Arts University, and Prof. Massimo Bricocoli, director of the Department of Architecture

and urban studies of Politecnico di Milano, for their spiritual support.

CONFLICT OF INTEREST

The authors declare no potential conflict of interest regarding the publication of this work. In addition, the authors have witnessed ethical issues, including plagiarism, informed consent, misconduct, data fabrication and, or falsification, double publication and, or submission, and redundancy.

REFERENCES

Aerts J P M, Uhlemann-Elmer S, Eilander D, and Ward P. J. 2020. Comparison of estimates of global flood models for flood hazard and exposed gross domestic product: A China case study. Volume 20, issue 12, NHESS, 20, 3245–3260, 2020, https://doi.org/10.5194/nhess-20-3245-2020

Aliloo, M., Mirgolami, M., & Hashempoor, P. (2019). Analysis of the Impact of the Urbanism and Architecture Rules and Regulations on the Physical Structure of Neighborhoods. Urban Planning Knowledge, 3(1), 71-83. https://doi: 10.22124/upk.2019.11996.1161 [In Persian]

Alizadeh. H, Habibi. K. 2011, Factors shaping historical Islamic cities of Muslims.Iranian Islamic city studies, 3 (1),19-30. [In Persian]

Assar, G. & Nazaripour. F. 2013, evaluating the performance of urban open spaces in the direction of strengthening and revitalizing neighborhood centers, Construction Engineering Quarterly, 39 series, pages 121-104[In Persian]

Barker J, Pan D, Koeckerling D, Baldwin AJ, West R. Effect of serial awake prone positioning on oxygenation in patients admitted to intensive care with COVID-19. Postgrad Med J. 2022 May;98(1159):360-364. https://doi: 10.1136/postgradmedj-2020-139631

Barton H & Tsourou C. 2011. Healthy Urban Planning. ISBN 9780203857755, 1st edition, Routledge, London, https://doi.org/10.4324/9780203857755

Bastani Rad, H. 1391, Koi (neighborhood) in Iranian cities of the first Islamic centuries, Journal of Historical Researches of Iran and Islam, serial 10, ISSN: 2099-2345, Iran [In Persian]

Bustamante G, Guzman V, Kobayashi L C., Finlay J. 2022. Mental health and well-being in times of Covid-19: A mixed-methods study of the role of neighborhood parks, outdoor spaces, and nature among U.S. older adults, Health and Place Journal, 76)2022) 102813, https://doi.org/10.1016/j.healthplace.2022.102813

Brown K & Mijic A. 2019. Integrating green and blue spaces into our cities: Making it happen. Imperial College London https://doi.org/10.13140/RG.2.2.22773.12002

Bryan, M.S., Sun, J., Jagai, J., Horton, D.E., Montgomery, A., Sargis, R., Argos, M., 2020. Coronavirus disease 2019 (COVID-19) mortality and neighborhood characteristics in Chicago. Ann. Epidemiol. 56, 47–54.

Chen C, Zou Y, Gao H. 2021. Role of neighborhood social support in stress coping and psychological well-being during the Covid -19pandemic: Evidence from Hubei, China, Health and Place Journal, 69)2021) 102532, https://doi.org/10.1016/j.healthplace.2021.102532 Cromer, S.J., Lakhani, C.M., Wexler, D.J., Burnett-Bowie, S.A.M., Udler, M., Patel, C.J., 2020. Geospatial Analysis of Individual and

Community-Level Socio-economic Factors Impacting SARS-CoV-2 Prevalence and Outcomes. medRxiv, 2020.09.30.20201830

Credit, K., 2020. Neighbourhood inequity: exploring the factors underlying racial and ethnic disparities in COVID-19 testing and infection rates using ZIP code data in Chicago and New York. Regional Science Policy & Practice 12, 1249–1271.

Dahlgren G, Whitehead M. 1991. Policies and Strategies to Promote Social Equity in Health. Stockholm, Sweden: Institute for Futures Studies.

Doostvandi, M., Akbari, M., & Ketabollahi, K. (2022). The flexibility of urban spaces during the Covid-19 pandemic. *Journal of Space and Place Studies*, 1401(23), 25-44. doi 10.22034/JSPR.2022.702050

Derks, J., Giessen, L., Winkel, G. 2020. Covid-19-induced visitor boom reveals the importance of forests as critical infrastructure. For. Policy Econ 118, 102253. https://doi.org/10.1016/J.FORPOL.2020.102253.

Dzhambov, A.M., Lercher, P., Browning, M.H.E.M., Stoyanov, D., Petrova, N., Novakov, S., Dimitrova, D.D. 2021. Does greenery experience indoors and outdoors provide an escape and support mental health during the Covid -19 quarantine? Environ. Res. 196, 110420. Https://doi.org/10.1016/j. envres.2020.110420.

Ehsan AM, De Silva MJ. Social capital and common mental disorder: a systematic review. J Epidemiol Community Health. 2015 Oct;69(10):1021-8. Https://doi:10.1136/jech-2015-205868. Epub 2015 Jul 15. P.M.I.D.: 26179447.

Eltarabily S, Elgheznawy D., 2020, Post-Pandemic Cities - The Impact of COVID-19 on Cities and Urban Design, Scientific & Academic Publishing, e-ISSN: 2168-5088, 2020; 10(3): 75-84, Https://doi:10.5923/j.arch.20201003.02

Emeruwa, U. N., Ona, S., Shaman, J. L., Turitz, A., Wright, J. D., Gyamfi-Bannerman, C., & Melamed, A. (2020). Associations between built environment, neighborhood socio-economic status, and SARS-CoV-2 infection among pregnant women in New York City. Jama, 324(4), 390-392

eslami, A., & Aminzadeh, B. (2013). A Comparative Study on the Concept and Design Principles of Iranian Mahalleh and Western Neighborhood. Hoviatshahr, 7(13), 33-45. [In Persian]

Fang. W & Wahba. S., 2020. Urban Density Is Not an Enemy in the Coronavirus Fight: Evidence from China, Sustainable Cities

Finlay, J.M., Kler, J.S., O'Shea, B.Q., Eastman, M.R., Vinson, Y.R., Kobayashi, L.C. 2021a. Coping during the Covid -19 pandemic: a qualitative study of older adults across the United States. Front. Public Health 9, 323. https://doi.org/10.3389/FPUBH.2021.643807/BIBTEX. Finlay, J.M., Meltzer, G., Cannon, M., Kobayashi, L.C. 2021b. Aging in place during a pandemic: neighborhood engagement and environments since the Covid -19 pandemic onset. Gerontologist. https://doi.org/10.1093/GERONT/GNAB169.

Geng. Y, Gu. J, Wang. J, Zhang. R., 2021 Smartphone addiction and depression, anxiety: The role of bedtime procrastination and self-control, Journal of Affective Disorders, Volume 293, 2021, Pages 415-421, ISSN 0165-0327, https://doi.org/10.1016/j.jad.2021.06.062.

Giles-Corti B, Vernez-Moudon A, Reis R, Turrell G, Dannenberg AL, Badland H, Foster S, Lowe M, Sallis JF, Stevenson M, Owen N. City planning and population health: a global challenge. Lancet. 2016 Dec 10;388(10062):2912-2924. https://doi.org/10.1016/S0140-

6736(16)30066-6. Epub 2016 Sep 23. P.M.I.D.: 27671668.

Grima, N & Corcoran, W & Hill-James, C & Langton, B & Sommer, H & Fisher, B. (2020). The importance of urban natural areas and urban ecosystem services during the COVID-19 pandemic. PLoS ONE. 15. e0243344. 10.1371/journal.pone.0243344.

Harris, R. 2020. Exploring the neighbourhood-level correlates of Covid-19 deaths in London using a difference across spatial boundaries method, Health & Place journal 66 (2020) 102446, https://doi.org/10.1016/j.healthplace.2020.102446

Henderson. J. V, Nigmatulina. D, Kriticos. S., 2021, Measuring urban economic density, Journal of Urban Economics, Volume 125, 103188, ISSN 0094-1190, https://doi.org/10.1016/j.jue.2019.103188.

Heo, W., Cho, S., & Lee, P. (2020). A.P.R. Financial Stress Scale: Development and Validation of a Multidimensional Measurement. *Journal of Financial Therapy, 11* (1) 2. https://doi.org/10.4148/1944-9771.1216

Huang, R., Xia, J., Chen, Y., Shan, C., & Wu, C. (2020). A family cluster of SARS-CoV-2 infection involving 11 patients in Nanjing, China. The Lancet Infectious Diseases, 20 (5), 534–535. Hui, D. S., Azhar, E. I., Madani, T. A., Ntoumi, F., Kock, R., Dar, O., et al. (2020). The continuing 2019-nCoV epidemic threat of novel coronaviruses to global health—the latest 2019 novel coronavirus outbreak in Wuhan, China. International Journal of Infectious Diseases, 91, 264–266.

Ketabollahi K, Mirgholami M, Doostvandi M 2023. Investigating the Intervention Plans of Urban Development From the Perspective of Islamic Jurisprudence. pos 2023; 5 (2), 205-224, URL: http://psp. modares.ac.ir/article-42-60431-en.html [In Persian]

Ketabollahi K & Mirgholami M. 2021. Healthy City, comparative analogy, the view of Hakim Bu Ali Sina and contemporary Western thinkers, 7th National Conference on Management Studies in Human Sciences, Tehran [In Persian]

Ketabollahi K, Ramezani M and Mirgholami M. 2021. Investigating the effects of the Covid-19 disease on household livelihoods and innovations in the post-covid period: the separated urban areas of Sanandaj, The first international conference on social capital and resilience, University of Tehran, Tehran[.In Persian]

Kang. L, Ma. S, Chen. M, Yang. J, Wang. Y, Li. R, Yao. L, Bai. H, Cai. Z, Yang. B. X, Hu. S, Zhang. K, Wang. G, Ma. C, Liu. Z. 2020, impact on mental health and perceptions of psychological care among medical and nursing staff in Wuhan during the 2019 novel coronavirus disease outbreak: A cross-sectional study, Brain, Behavior, and Immunity, Volume 87, July 2020, Pages 11-17, https://doi.org/10.1016/j.bbi.2020.03.028

Impact on mental health and perceptions of psychological care among medical and nursing staff in Wuhan during the 2019 novel coronavirus disease outbreak: A cross-sectional study,

Brain, Behavior, and Immunity, Volume 87, 2020, Pages 11-17, ISSN 0889-1591, https://doi.org/10.1016/j.bbi.2020.03.028.

Kani salmi, S., & Safari, H. (2019). Analyzing and investigating the indices and factors of creative tourism in urban rusty contexture of Isfahan (Case study: Joybere quarter). *Journal of Innovation and Creativity in Human Science*, 9(1), 115-152. [In Persian]

Lai -C-C, Shih T-P, Ko W-C, Tang H-J, Hsueh P-R. Severe acute respiratory syndrome coronavirus 2 (SARS-CoV-2) and coronavirus

disease-2019 (COVID-19): the epidemic and the challenges. Int J Antimicrob Agents. 2020;55(3):105924. https://doi: 10.1016/j.ijantimicag.2020.105924

Lak A, Hakimian P, Sharif A. 2021. An evaluative model for assessing pandemic resilience at the neighborhood level: The case of Tehran, Sustainable Cities and Society Journal, 75, 103410, https://doi.org/10.1016/j.scs.2021.103410

Larson, L.R., Mullenbach, L.E., Browning, M.H.E.M., Rigolon, A., Thomsen, J., Metcalf, E. C., Reigner, N.P., Sharaievska, I., McAnirlin, O., D'Antonio, A., Cloutier, S., Helbich, M., Labib, S.M. 2022. Greenspace and park use associated with less emotional distress among college students in the United States during the Covid -19 pandemic. Environ. Res. 204, 112367. https://doi.org/10.1016/J. ENVRES.2021.112367.

Latifi, Gh & SafariChabok, N., 2013. Regeneration of neighbourhood new urbanism principles times in Islamic Iranian cities. *Motaleate Shahri*, 2(8), 3-12.

Lee, J., Lim, H., Allen, J., & Choi, G. (2021). Multiple mediating effects of conflicts with parents and self-esteem on the relationship between economic status and depression among middle school students since COVID-19. Frontiers in Psychology, 12, 712219. https://doi.org/10.3389/fpsyg.2021.712219

Lesser, I.A., Nienhuis, C.P. 2020. The impact of Covid-19 on physical activity behavior and well-being of Canadians. Int. J. Environ. Res. Publ. Health 17. https://doi.org/ 10.3390/ijerph17113899.

Levinger, P., Cerin, E., Milner, C., Hill, K.D. 2021. Older people and nature: the benefits of outdoors, parks, and nature in light of Covid -19 and beyond—where to from here? Int. J. Environ. Health Res. https://doi.org/10.1080/09603123.2021.1879739.

Megahed NA, Ghoneim EM. Antivirus-built environment: Lessons learned from Covid-19 pandemic. Sustain Cities Soc. 2020 Oct;61:102350. https://doi:10.1016/j.scs.2020.102350. Epub 2020 Jun 24. P.M.I.D.: 32834930; P.M.C.I.D.: PMC7313520.

Mitra R, Moore S A., Gillespie M, Faulkner G, Vanderloo L M., Chulak-Bozzer T, Rhodes R E., Brussoni M, Tremblay M S. 2020. Healthy movement behaviours in children and youth during the Covid-19 pandemic: Exploring the role of the neighbourhood environment, Health & Place journal, 65 102418, https://doi.org/10.1016/j.healthplace.2020.102418

Naghi Zadeh M. 2008. Islamic City and Architecture, Vol 1, Isafahan, Entesharat Mani [In Persian]

Neiman, D. & Wentz, L. 2019. The compelling link between physical activity and the body's defense system. Journal of Sport and Health Science. 8(3): 201–217. Available at: https://www.ncbi.nlm.nih.gov/pmc/articles/PMC6523821/ (Accessed 06/11/19).

Nguyen, Q.C., Huang, Y., Kumar, A., Duan, H., Tasdizen, T., 2020. Using 164 million google street view images to derive built environment predictors of COVID-19 cases. Int. J. Environ. Res. Publ. Health 17, 6359.

Niedzwiedz CL, Green MJ, Benzeval M, Campbell D, Craig P, Demou E, Leyland A, Pearce A, Thomson R, Whitley E, Katikireddi SV. Mental health and health behaviours before and during the initial phase of the COVID-19 lockdown: longitudinal analyses of the U.K. Household Longitudinal Study. J Epidemiol Community Health. 2021

Mar;75(3):224-231. https://doi:10.1136/jech-2020-215060. Epub 2020 Sep 25. P.M.I.D.: 32978210; P.M.C.I.D.: PMC7892383.

Nourian, F., Elahizadeh, M. H., & Abdulahi Sabet, M. M. (2014). Developing a set of site location criteria for mosques within the urban land use framework. *Honar-Ha-Ye-Ziba: Memary Va Shahrsazi*, 19(3), 39-52. https://doi:10.22059/jfaup.2014.55403

O'Donnell J, 'Ardenas D, Orazani N, Evans A, Reynolds K J. 2022. The longitudinal effect of Covid -19 infections and lockdown on mental health and the protective effect of neighbourhood social relations, Social Science & Medicine Journal, 297 114821, https://doi.org/10.1016/j.socscimed.2022.114821

Ottoni, C. A., Winters, M., & Sims-Gould, J. (2022). "We see each other from a distance": Neighbourhood social relationships during the COVID-19 pandemic matter for older adults' social connectedness. Health & Place, 76, 102844.

Petrillo, A& Pasqui, G., 2022. Cities Learning from a Pandemic Towards Preparedness., Edited By Simonetta Armondi, Alessandro Balducci, Martina Bovo, Beatrice Galimberti, Routledge Publisher, Italy.

Pouso S, Borja Á, Fleming LE, Gómez-Baggethun E, White MP, Uyarra MC. Contact with blue-green spaces during the COVID-19 pandemic lockdown beneficial for mental health. Sci Total Environ. 2021 Feb 20;756:143984. https://doi:10.1016/j.scitotenv.2020.143984. Epub 2020 Nov 26. P.M.I.D.: 33277006; P.M.C.I.D.: PMC7688424. Public Health England. 2020. Disparities in the Risk and Outcomes of Covid -19. Public Health England, London.

Ren, J. L., Zhang, A. H., & Wang, X. J. (2020). Traditional Chinese medicine for COVID-19 treatment. Pharmacological Research, 155, 104743

Rocklov, J., Jödin, H. 2020. High population densities catalyse the spread of Covid -19. J. Trav. Med. 27 (3) https://doi.org/10.1093/jtm/taaa038.

Ruiz, F., Suárez Falcón, J. C., Flórez, C. L., Odriozola-González, P., Tovar, D., López-González, S., & Baeza-Martín, R. (2019). Validity of the Satisfaction with Life Scale in Colombia and factorial equivalence with Spanish data. *Revista latinoamericana de psicología*, 51(2). http://dx.doi.org/10.14349/rlp.2019.v51.n2.1

Salama AM. Coronavirus questions that will not go away: interrogating urban and socio-spatial implications of COVID-19 measures [version 1; peer review: 3 approved]. Emerald Open Res 2020, 2:14 (https://doi.org/10.35241/emeraldopenres.13561.1)

Sallis JF, Cerin E, Conway TL, Adams MA, Frank LD, Pratt M, Salvo D, Schipperijn J, Smith G, Cain KL, Davey R, Kerr J, Lai PC, Mitáš J, Reis R, Sarmiento OL, Schofield G, Troelsen J, Van Dyck D, De Bourdeaudhuij I, Owen N. Physical activity in relation to urban environments in 14 cities worldwide: a cross-sectional study. Lancet. 2016 May 28;387(10034):2207-17. https://doi.org/10.1016/S0140-6736(15)01284-2. Epub 2016 Apr 1. Erratum in: Lancet. 2016 May 28;387(10034):2198. P.M.I.D.: 27045735.

Saremi H and Ghazaei, M. 2021. Examining the role of selective segregation in the formation of neighborhoods with emphasis on Islamic, Iranian, and Western ideas, Danesh Shahrsazi, 5(4), 325-343. doi 10.22124/U.P.K.2021.16199.1439 [In Persian]

Sharifi A, Khavarian-Garmsir AR. The COVID-19 pandemic:

Impacts on cities and major lessons for urban planning, design, and management. Sci Total Environ. 2020 Dec 20;749:14239.https://doi.org/10.1016/j.scitotenv.2020.142391. Epub 2020 Sep 18. P.M.I.D.: 33370924; P.M.C.I.D.: PMC7499053.

Soga. M, Evans. M J, Cox. D T. C, Gaston. K J. 2021. Impacts of the COVID-19 pandemic on human–nature interactions: Pathways, evidence, and implications. People and nature journal. Volume3, Issue3, Pages 518-527, https://doi.org/10.1002/pan3.10201

Soltanzadeh, H. 1389. Urban spaces in historical contexts of Iran, Publisher of Cultural Research Office, Volume 4, Tehran, Iran [In Persian]

Thompson, A.G. 2007. The Meaning of Patient Involvement and Participation in Health Care Consultations: A Taxonomy. Social Science & Medicine: Medical Anthropology, 64, 1297-1310. http://dx.doi.org/10.1016/j.socscimed.2006.11.002

Tomasso LP, Yin J, Cedeño Laurent JG, Chen JT, Catalano PJ, Spengler JD. The Relationship between Nature Deprivation and Individual Wellbeing across Urban Gradients under COVID-19. *International Journal of Environmental Research and Public Health*. 2021; 18(4):1511. https://doi.org/10.3390/ijerph18041511

Townshend N, Nichols M, Scarborough P, Rayner M. Cardiovascular disease in Europe--epidemiological update 2015. Eur Heart J. 2015 Oct 21;36(40):2696-705. https://doi.org/10.1093/eurheartj/ehv428. Epub 2015 Aug 25. P.M.I.D.: 26306399.

Venter. Z.Z. S, Barton. David N, Gundersen. V, Figari. H, Nowell. Megan S., 2021, Back to nature: Norwegians sustain increased recreational use of urban green space months after the COVID-19 outbreak, Landscape and Urban Planning, Volume 214, 2021, 104175, ISSN 0169-2046, https://doi.org/10.1016/j.landurbplan.2021.104175. World Health Organization. (WHO), 1998. The Jakarta Declaration:

on leading health promotion into the 21st century= Déclaration de Jakarta sur la promotion de la santé au XXIe siécle. World Health Organization.https://apps.who.int/iris/handle/10665/63698

WHO. 2020. Coronavirus disease (Covid-19) pandemic: WHO characterizes Covid -19 as a pandemic. Retrieved 23 May 2020, from. https://www. who. Int/emergencies/diseases/novel-coronavirus-2019/events-as-they-happen.

Xu, Z., Shi, L., Wang, Y., Zhang, J., Huang, L., Zhang, C., et al., 2020. Pathological findings of Covid -19 associated with acute respiratory distress syndrome. Lancet Respir. Med. 8 (4), 420–422.

You, H., Wu, X., Guo, X., 2020. Distribution of COVID-19 morbidity rate in association with social and economic factors in Wuhan, China: implications for urban development. Int. J. Environ. Res. Publ. Health 17, 3417.

Young, Lisa; O'Connor, Justen; Alfrey, Laura (2022). Moving from physical literacy to co-existing physical literacies: What is the problem? Monash University. Dataset. https://doi.org/10.26180/19345001.v2

Zhou, P., Yang, X.-L., Wang, X.-G., Hu, B., Zhang, L., Zhang, W., et al. (2020). A pneumonia outbreak associated with a new coronavirus of probable bat origin. Nature, 579(7798), 270–273.

Zhang, X.N., Wang, W.W., Harris, R., Leckie, G. 2020. Analysing inter-provincial urban migration flows in China: A new multilevel gravity model approach. Migration Studies 8 (1), 19–42.

Zhang Xiaomeng, Sun Ziwen, Ashcroft Thulani, Dozier Marshall, Ostrishko Kayla, Krishan Prerna, McSwiggan Emilie, Keller Mark'eta and Douglas Margaret. 2022. Compact cities and the Covid -19 pandemic: Systematic review of the associations between transmission of Covid-19 or other respiratory viruses and population density or other features of neighbourhood design, Health and Place Journal, 76 (2022) 102827, https://doi.org/10.1016/j.healthplace.2022.102827



© 2024 by author(s); Published by Science and Research Branch Islamic Azad University, This for open Access publication is under the Creative Commons Attribution International License (CC BY 4.0). (http://creativecommons.org/licenses/by/4.0/)